# **INTRODUCTION**

## **TOWN BACKGROUND**

## Location and Overview

The Town of Cedarburg is located in Ozaukee County, Wisconsin. The Town currently shares borders with the Cities of Cedarburg and Mequon, the Village of Grafton, and the Towns of Grafton, Jackson, Saukville, and Trenton. The Town is also in close proximity to the City of Milwaukee.


Major transportation arterials located within the Town include: County Trunk Highway I (runs north-south through the Town), County Trunk Highway NN (runs northwest-southeast through the Town), State Trunk Highway 60 (runs east-west through the Town), and State Trunk Highway 181 (runs north-south through the Town).

Much of the land in the Town of Cedarburg is comprised of exclusive agricultural, agricultural/rural residential, and residential.

The business and industrial uses within the Town are concentrated around the Five Corners intersection.



The Town of Cedarburg in Ozaukee County Source: Ozaukee County Highway Map



Town of Cedarburg Minute Book Source: Town of Cedarburg



Covered Bridge, Cedarburg, WI Source: Town of Cedarburg

#### HISTORY OF THE TOWN

The following information for the Town was compiled by Carol Boettcher, Town Landmark Commission member, in 2007.

## Early History

The Town of Cedarburg's earliest beginnings trace their roots, initially, to the Town of Grafton which was incorporated by the State legislature on January 26, 1846. This encompassed all of Township 10, Ranges 21 and 22 East. Sometime in early 1849, the Town of Cedarburg was separated and officially incorporated with the first meeting of Town supervisors on April 3, 1849.

The origin of the name "Cedarburg" has been lost to the ages. When the area known today as Ozaukee county was surveyed in March 1837, the surveyor of record, in his notes, referred to "Cedar Creek" (the stream) in his land description of the section within Township 10 Range 21 East. The spelling of 'burg' is definitely of German extraction. A 'burg', in German, refers to a "fortress", which the area could have resembled in the 1840's. Considering the area became populated by ethnic Germans, it appears the name was derived from the combination of the name of the dominant feature "Cedar Creek" and the German 'burg.' (The German word 'berg', on the other hand, refers to a mountain or hill, which the area definitely was not. Thode, Ernest, German-English Genealogical Dictionary, Baltimore, MD: Genealogical Publishing Co. Inc. 1992).

The first men to hold office for the new town were: William Vogenitz, Henry Krohn and Edward Nolan, supervisors; Charles E. Chamberlin, Town Clerk; Valentine Hahn, Jr., Town superintendent of schools; Charles E. Chamberlin and William Halpin, Justices of the Peace; James Wheelock, Christopher Burns, Hugh McElroy, W. Hartsman, Edward Lynch, John Smith, Peter Krause, Patrick Dougherty, John Fitzgerald, Fredrick Hilgen, Fredrich Schleiffer, Michael Hickey and James Nolan, overseers of highways of the road districts in which they resided. (Town of Cedarburg Minute Book, Volume 1, Page 1.)

Squatters were the earliest initial 'white settlers', however, most did not stay once the financial panic of 1837 swept through the country. Among those listed in June 1836 was E. P. Shaw in Hamilton (NE 1/4, Sec. 35), and in June 1837 A. S. Putney in Horns Corners (SW 1/4, Sec. 9), Moses Chandler in Kaehlers Mill (NE 1/4, Sec. 9), and Reuben Wells at Five Corners (NW 1/4, Sec. 22).

The earliest land sales noted (after the official opening at Green Bay in late 1835) were those of Ann Gurnsey Noyes, Eliphalet Cramer, George B. Warren and Jonathan Spencer in March 1839. They purchased land patents to acreage which was primarily located along the banks of Cedar Creek, in particular where the prospects for establishing water-powered mills appeared the most advantageous.

### Historic Features: Past and Present

The most recognizable, and perhaps most famous, feature of the Town is that of the Covered Bridge. This structure is the last remaining original covered wooden bridge in the state of Wisconsin. In 1850, Michael Hickey was paid \$38.00 to build a bridge near his residence. This simple structure eventually was severely damaged in the spring flooding of 1876. Residents then petitioned the Town for a new bridge, citing "the said bridge is a comfort for all the Citizens in



the north part of the Town, not only for local communication." (Copy of Original "Petition of Citizens and Taxpayers of Town of Cedarburg", dated 18 May 1876.)

The style of the structure is known as Town lattice. The planking and timber was obtained from a mill located near Baraboo, Wisconsin, which cut and squared all lumber. White pine was the specie of choice for the 120 foot single span. (The lumber was transported over 75 miles.) The original builder added board and batten siding which seems to have helped the bridge withstand the harsh winters of the northern climate. Being 'covered', it provided protection from inclement weather while traveling and helped to stave off deterioration of the decking.

A center support was added in 1927 with the advent of increased vehicular traffic and heavier loads. The bridge came under the jurisdiction of the county highway department in the 1940's, and was officially retired from service in 1962. The Port Washington chapter of the D.A.R. officially recognized the historic nature of the bridge with a plaque in 1955, which is located over the south entrance.

#### Deckers Corners

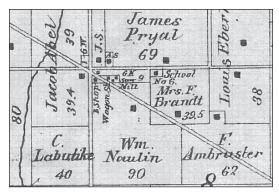
This Town of Cedarburg community is said to have been named after a German by the name of Carl Ludwig Deecke (1814-1864) and is located at the present day intersections of Pleasant Valley, Granville Roads and Highway NN. These roads form a type of six-way intersection with the old fieldstone tavern building (restored in the 1990's) forming the centerpiece of the settlement.

In addition to the tavern, the area originally contained a blacksmith shop, wagon shop, cheese factory, sawmill, district school number 6, and a lime kiln (Plat Book of Washington & Ozaukee Counties Minneapolis, MN: C.M. Foote & Company, 1892). The school, wagon shop, stone tavern, and cheese factory buildings remain.

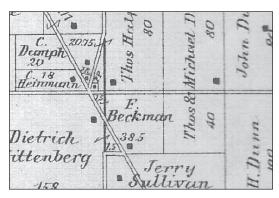
# Five Corners

This area is located at the present day intersections of Highways 60, NN and Covered Bridge Road. Travelers heading north from the City of Cedarburg to this community would have had to traverse a large, swampy, low lying area from which they would have viewed in the distance Rinn's Tavern, the creamery, and the Patrick Halpin homestead all seated on a small hill. The crossroad also was home to a blacksmith shop and a cider press.

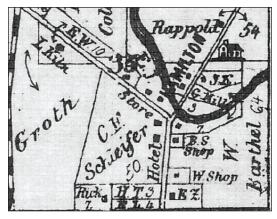
Today, the only commercial structure which remains virtually unchanged is Rinn's Tavern. The dance hall, originally built as a separate structure, was incorporated into the present structure (the roof line is still visible). The creamery building still remains (7676 Highway 60); however, it has been altered beyond recognition. The Halpin home, which was on Covered Bridge Road just north of the tavern, was moved to the Ozaukee County Pioneer Village in the Town of Saukville in the early 1970's. The accompanying barn was demolished. Another home located on the northeast corner of Highway 60 and Covered Bridge Road was demolished to accommodate the present Kohl's Flooring building and parking lot. The Diedrich Wittenberg (1267 Highway NN), Michael Sullivan (1167 Highway NN), and Fred Beckmann (1214 Highway NN) homes remain.



Deckers Corners, Cedarburg, WI Source: Town of Cedarburg



Five Corners, Cedarburg, WI Source: Town of Cedarburg



Hamilton Settlement, Cedarburg, WI Source: Town of Cedarburg

It has been said that this area has also been called 'Kennedy's Corners', though documentation of this is has not been found.

## **Hamilton**

The name of this small community was originally known as New Dublin by the mostly Irish population which settled near this area. According to the United States Post Office, New Dublin was the fifth stop north of Milwaukee on the Green Bay trail mail run ("Parental Stories of Pioneer Times", Dr. Bernard J. Cigrand; Port Washington Star (Port Washington, WI), 30 December 1916).

In the spring of 1848, this settlement became known as Hamilton. It has been said the name is in honor of William Stevens Hamilton (1797-1850), son of Alexander Hamilton (1757-1804), who was known to have come to Wisconsin in 1827 to engage in mining and smelting in the southeast area of the state. He attended the U. S. Military Academy in West Point; however, he left before graduating to become a surveyor. He was known to have driven cattle to Fort Howard through the Hamilton area in the late 1820's following the Green Bay Trail.

Joseph Gardiner (also known in early sources as "Miserly Joe"), an early surveyor for the Green Bay Trail, is said to have lived in a shack just off the trail. As to how long Gardiner resided in Hamilton, not much is known.

One of the earliest permanent residents to settle in Hamilton was Edward H. [Eduard] Janssen (1815-1877). He emigrated from Germany and arrived in Ozaukee County in 1840. He initially settled on 40 acres in section 23 in Mequon. He sold the property to Adolph Zimmermann in about 1855.

He purchased acreage in Hamilton and set about to establish a grist mill on the banks of Cedar Creek located on the Green Bay Trail in 1854 with his brother, Theodore, and William Gaitzsch. The trio named the new structure the Hamilton Grist Mill. It was located on the sight of a former saw mill which was operating as early 1847.

After Edward's brother and his partner, Gaitzsch, both died, he was left with sole ownership of the mill. In about 1861, Janssen sold the mill to Andreas Bodendoerfer (1828-1908) and it became known as the Concordia Mill. Bodendoerfer built a large home in which to house his 19 children and the workers who were employed in his mill. The "Big House", as it was known, although built of stone, was unfortunately destroyed by fire in the late 1800's.

Janssen built a lovely stone home for himself in about 1854 and also Turn Halle in about 1867 for use by members of the Cedarburg Turn Verein. Both structures still stand.

Another charming reminder of bygone days is the Apothecary Shop located on the Trail just north of Pioneer Road (Highway C). It is said to have been built some time between 1860 and 1864, and functioned as a general store for its residents. When its owner, Herman Lindner (1843-1911), passed away, it slowly deteriorated from neglect. The structure is currently being restored.



#### Horns Corners

Frederick W. Horn (1815-1893), known as the 'Sage of Cedarburg,' is said to have settled at the present day intersection of Highway NN and Horns Corners Road for a short time. The corner took its name from this gentleman in about 1857. However, it was referred to as Pleasant Valley in 1864 for about one year.

A post office was in operation from about 1857 until about 1910. This was located in a tavern and store operated by Herman Schellenberg (1842-1922), a Sachsen-born immigrant who came to the U.S. in 1855. In 1872, after having operated a farm in the Town of Trenton, he opened his general store and saloon, which he ran until his death. Schellenberg Park was the place to be on many an occasion as he hosted local balls including masquerades, Sylvester Eve, and many picnics.

The Schellenberg building (home/general store) was demolished in the late 1970's. The bar/restaurant presently located at the intersection is the third to occupy the site as a tavern. The second tavern/dance hall is a quonset-shaped structure, located just north of the third one, and is currently in a state of disrepair (Obituary of Herman Schellenberg, Port Washington Pilot, 13 April 1922).

A German Lutheran church may have been located for a short period of time approximately within 500 feet southeast of the intersection. Local residents tell of possible pauper graves near 1778 Highway NN. The home on the southwest corner was operating a funeral home at one time. There was also a blacksmith shop and hotel at this intersection.

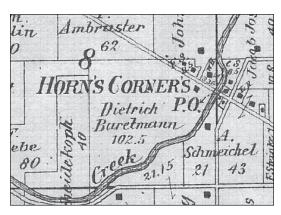
## Kaehlers Mill

At the intersection of present day Covered Bridge and Kaehlers Mill Roads in the town was the local crossroad community of Kaehlers Mill. According to Uhlig family history, the Carl Uhlig family emigrated from Saxony, Germany in about 1847. The family had been millers in their native town. Upon reaching the port of New York, Carl passed away in Buffalo, NY. His widow and five children left, settling on 80 acres in the Town of Cedarburg, which encompassed almost one quarter mile of Cedar Creek.

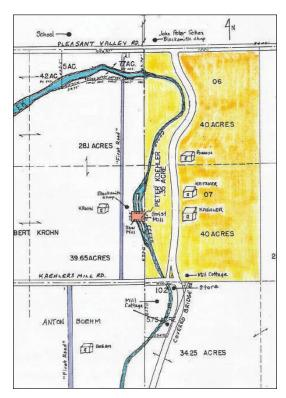
Uhlig family history is unclear whether son, Carl F., actually built a grist mill which was destroyed by fire, or if he went bankrupt before the completion of it (Personal correspondence dated 8 July 1998 from Ralph D. Harrity, West Caldwell, NJ - Uhlig descendant). His occupation is listed as "farmer" in the 1850 Federal U.S. census and there were no "millers" to be found in the immediate area. However, according to Town Minutes, he did build a mill, possibly met with a setback and decided selling out was the more prudent option (United States Federal census 1850 Washington county, Wisconsin, Town of Cedarburg).

Johanna Sophia Uhlig (Carl Sr.'s widow) sold the west 1/2 of the northwest 1/4 of Section 10 to J. H. Kaehler for \$4,000 on 14 October 1851. The family is then said to have moved to Nebraska.

In April 1858, he married Adelaide Blake (1841-1935), the daughter of his employer, Barnum Blake. An ambitious man at an early age, Peter Kaehler aspired to become a merchant in Port Washington



Horns Corners, Cedarburg, WI Source: Town of Cedarburg



Kaehlers Mill, Cedarburg, WI Source: Town of Cedarburg

after establishing a store there in 1859. It is said that he petitioned the legislature for permission to become a merchant before the legal age of 21 (Cedarburg News Cedarburg, WI, 24 December 1902). By 1860, he had established a profitable thriving merchant business in downtown Port Washington, employing two clerks. One was his brother, William, and the other was a young Luxembourger.

During the late 1850's and into the 1860's, at least one grist miller and one saw miller tried to establish business in the settlement area. By 1860, Charles Müller was working in the grist mill, while Anton Boehm, a Bohemian immigrant, was running a sawmill. It is not currently known when Kaehler took over ownership of both mills.

Probably upon the death of his mother, Sophia, Peter moved his young family to his father's Town of Cedarburg property. At some point, Peter acquired one-third of an acre from the Krohn family on Cedar Creek. This is the land which is believed to have been the site of the grist mill.

After the move, Kaehler became active in local politics and civic enterprises. He was on the executive committee for the Ozaukee County Agricultural Society which was responsible for operating the annual county fair. He provided services for the Town and lumber for many local building projects.

At some point it is said that he established a general store on the corner of present day intersection of Kaehlers Mill and Covered Bridge Roads since he had previously operated such a business in Port Washington. The store may also have functioned as a post office for local residents to send and receive mail. Several mill cottages are said to have been located near the intersection as well.

The mills fell into disrepair after the Kaehler family moved to Chicago in the late 1880's following a very lengthy and nasty court battle over property taxes. He established a grain, feed and flour business and left his wife a sizable estate when he passed away in 1902.

The last traces of the mills disappeared in 1903 when the lumber and metal were salvaged and sold off (Cedarburg News, Cedarburg, WI, 2 December 1903). The only buildings remaining from this settlement are the blacksmith shop (located on the former Krohn homestead) and the store, which has since been converted to a single family residence. The mill race is still visible in winter months.

#### Native American Influences

There were several Native American activity areas in the Town of Cedarburg. The one which was probably the largest and oldest in the area was located in the former "Hilgen Spring Park" which is now a housing project in the City of Cedarburg.

At one time it contained at least three burial mounds which were dated to the Early Woodland Time Period (460 B.C.) (Van Langen, Howard & Thomas F. Kehoe, Hilgen Spring Park Mound Group, The Wisconsin Archeologist, March 1971, Vol. 52, No. 1, (Milwaukee, WI: The Wisconsin Archeology Society, 1971), p. 18). Unfortunately, these have since been destroyed by new development.



One other area within the present township limits is located near Granville and Cedar Creek Roads and has been identified as a campsite. Several artifacts were found and catalogued in the early 1960's (Daalmann, Elmer C., A Campsite in Cedarburg Township, Ozaukee County, The Wisconsin Archeologist, December 1964, Vol. 45, No. 4, Milwaukee, WI: The Wisconsin Archeology Society, 1964), p. 175-178). This area has seen recent housing development activity.

## PAST PLANNING IN THE TOWN

The Town has completed the following plans since 1995:

- Comprehensive Land Use Plan, 1995
- Master Bicycle and Pedestrian Route Plan, 1999
- Comprehensive Park Plan, 2009
- Five Corners Master Plan, 2006
- Adopted Comprehensive Plan, 2008
- Amended Comprehensive Plan, 2009, 2012

#### **GENERAL DEMOGRAPHIC DATA**

Demographic data, trends, and projections are useful tools in gaining an understanding of the composition and needs of a community. Comparing the Town to nearby places can describe how it relates to the dynamics of surrounding communities. The following data describe the demographic composition of the Town of Cedarburg.

The City-Village Average in the following tables includes the City of Cedarburg, the City of Mequon, and the Village of Grafton. The Town Average includes the Towns of Grafton, Jackson, Saukville, and Trenton.

#### Population

The Town of Cedarburg has increased in population over the last 30 years, following the same pattern as Ozaukee County as a whole (Table 1). The largest percent change in population for both the Town and the County occurred between 1970 and 1980, with increases of 38.9% and 23.0% respectively. Other cities and villages in Ozaukee County experienced similar growth over the decades.

Among the cities and villages that border the Town, the City of Mequon maintains the highest population at 22,643, while the Village of Grafton has the lowest with 10,464. The Town of Cedarburg's population, according to the last Census, is 5,550.

TABLE 1: Population.

	Southeaster	n Wisconsin	Ozaukee County		Town of Cedarburg		City-Village Average		Town Average	
	Total	% Change	Total	% Change	Total	% Change	Total	% Change	Total	% Change
1970	-	-	54,461	-	3,774	-	7,049	-	2,322	-
1980	-	-	66,981	23.0%	5,244	38.9%	12,287	74.3%	2,586	11.4%
1990	1,810,364	-	72,831	8.7%	5,143	-1.9%	12,707	3.4%	2,708	4.7%
2000	1,932,908	6.8%	82,317	14.4%	5,550	7.9%	14,672	15.5%	3,423	26.4%

Source: U.S. Census Bureau and SEWRPC

## **Population Projections**

The population estimate for the Town in 2005 was 5,778 (Table 2). Based on the population estimates for Ozaukee County provided by U.S. Bureau of Census and SEWRPC, it is assumed that the Town of Cedarburg will grow parallel to the County. Based on this assumption, the projected population for the Town in 2035 is 6,825 persons. This is an increase of 1,047 persons from 2005 to 2035, or roughly 18%.

TABLE 2: Population Projections.

	Town of C	Cedarburg
	Total	% Change
2005	5,778	4.10%
2010	5,980	3.50%
2015	6,172	3.20%
2020	6,381	3.40%
2025	6,579	3.10%
2030	6,737	2.40%
2035	6,825	1.30%

#### <u>Age</u>

The majority of the Town of Cedarburg's population lies within the 35 to 54 age range, which is true for bordering cities and villages, Ozaukee County, and all of Southeastern Wisconsin (Table 3). The median age in Cedarburg is 41.1, which is slightly higher than the median age for surrounding areas. The Town has a lower percentage of persons in the 20 to 34 age range in comparison with the County and Southeastern Wisconsin.

TABLE 3: Age.

	Southeastern Wisconsin		Ozaukee County		Town of Cedarburg		City-Village Average		Town A	verage
	Total	% of Total	Total	% of Total	Total	% of Total	Total	% of Total	Total	% of Total
0-9	276,609	14.3%	11,165	13.6%	737	13.3%	1,986	13.5%	438	12.8%
10-19	288,787	14.9%	12,839	15.6%	1,004	18.0%	2,353	16.0%	554	16.2%
20-34	388,005	20.1%	11,986	14.5%	523	9.4%	1,902	13.0%	451	13.2%
35-54	580,319	30.0%	27,821	33.8%	2,096	37.8%	4,992	34.0%	1,244	36.3%
55-64	158,164	8.2%	8,149	9.9%	677	12.2%	1,508	10.3%	403	11.8%
65-84	209,481	10.8%	9,177	11.1%	471	8.5%	1,731	11.8%	312	9.1%
85+	31,543	1.6%	1,180	1.5%	42	0.8%	199	1.4%	21	0.6%
Median Age	-	-	38.9	-	41.1	-	39.6	-	39.4	-

Source: U.S. Census Bureau and SEWRPC

#### Race

The Town of Cedarburg is approximately 98.9% White, with the next highest percentage falling in the "Two or More Races" category at 0.4% (Table 4). This is consistent with bordering towns; however, it is not representative of the totals for Southeastern Wisconsin.

TABLE 4: Race.

	Southeastern Wisconsin		Ozauke	Ozaukee County		Town of Cedarburg		City-Village Average		Average
	Total	% of Total	Total	% of Total	Total	% of Total	Total	% of Total	Total	% of Total
White	1,534,464	79.4%	79,621	96.8%	5,487	98.9%	14,085	96.0%	3,372	98.5%
African American	263,200	13.6%	765	0.9%	8	0.1%	192	1.3%	7	0.2%
American Indian/Alaska Native	9,510	0.5%	162	0.2%	10	0.2%	20	0.1%	7	0.2%
Asian	34,438	1.8%	882	1.1%	19	0.3%	231	1.6%	10	0.3%
Native Hawaiian/Other Pacific Islander	716	0.0%	14	0.0%	0	0.0%	3	0.0%	1	0.0%
Some Other Race Alone	58,157	3.0%	276	0.3%	6	0.1%	36	0.2%	10	0.3%
Two or More Races	32.423	1.7%	597	0.7%	20	0.4%	104	0.7%	16	0.5%

Source: U.S. Census Bureau and SEWRPC

## Educational Attainment

Of all persons age 25 and older in the Town of Cedarburg, 93.2% received a high school degree or higher. (Table 5) Approximately 38.4% of all persons 25 and older received a bachelors degree or higher. This follows the pattern of Ozaukee County figures for higher education, but is lower than the figures for the surrounding cities and villages. The Town of Cedarburg has retained stronger numbers for higher education than Southeastern Wisconsin as a whole.

TABLE 5: Educational Attainment.

	Southeastern Wisconsin		Ozaukee County		Town of C	edarburg	City-Village Average		Town Average	
	Total	% of Total	Total	% of Total	Total	% of Total	Total	% of Total	Total	% of Total
Population 25 Years and Over	1,243,854	100.0%	54,912	100.0%	3,863	100.0%	9,732	100.0%	2,362	100.0%
Less Than 9th Grade	59,587	4.8%	1,595	2.9%	125	3.2%	220	2.3%	108	4.6%
9th to 12th (No Diploma)	136,211	11.0%	2,878	5.2%	138	3.6%	396	4.1%	144	6.1%
High School Graduate	372,955	30.0%	13,274	24.2%	882	22.8%	1,852	19.0%	775	32.8%
Some College or Associate's Degree	358,403	28.8%	15,964	29.1%	1,237	32.0%	2,616	26.9%	707	29.9%
Bachelor or Graduate Degree	316,698	25.5%	21,201	38.6%	1,481	38.4%	4,648	47.8%	628	26.6%
High School Graduate or Higher	1,048,056	84.3%	50,439	91.9%	3,600	93.2%	9,116	93.7%	2,110	89.3%

#### Income

The median household income in the Town of Cedarburg was \$75,909 in 1999 (Table 6). This number was higher than all bordering cities, villages, and towns except for the City of Mequon, where the median household income was \$90,733. The Town of Cedarburg's median household income was also higher than Ozaukee County as a whole. Many of the residents (23.8%) in Cedarburg earned between \$50,000 and \$74,999.

#### TABLE 6: Income.

...--...

	Southeastern Wisconsin		Ozaukee County		Town of Cedarburg		City-Village Average		Town Average	
	Total	% of Total	Total	% of Total	Total	% of Total	Total	% of Total	Total	% of Total
Households	749,634	100.0%	30,887	100.0%	1,903	100.0%	4,503	100.0%	1,234	100.0%
Less Than \$10,000	56,195	7.5%	837	2.7%	30	1.6%	82	1.8%	26	2.1%
\$10,000 to \$34,999	222,507	29.7%	6,184	20.0%	275	14.5%	730	16.2%	229	18.6%
\$35,000 to \$49,999	125,222	16.7%	4,360	14.1%	182	9.6%	564	12.5%	167	13.5%
\$50,000 to \$74,999	164,084	21.9%	7,324	23.7%	453	23.8%	919	20.4%	345	28.0%
\$75,000 to \$99,999	91,480	12.2%	4,789	15.5%	340	17.9%	687	15.3%	214	17.3%
\$100,000 to \$149,999	60,794	8.1%	4,234	13.7%	379	19.9%	786	17.5%	192	15.6%
\$150,000 to \$199,999	14,148	1.9%	1,311	4.2%	123	6.5%	273	6.1%	27	2.2%
\$200,000+	15,204	2.0%	1,848	6.1%	121	6.4%	462	10.3%	36	2.9%
Median Household Income	-	-	\$62,745	-	\$75,909	-	\$70,288	-	\$63,856	-

Source: U.S. Census Bureau and SEWRPC

## Employment Status

Among the population age 16 and older in the Town of Cedarburg, 73.1% are in the civilian labor force (Table 7). Of those individuals, only 0.8% are unemployed. This percentage is lower than all other bordering communities with the exception of the Town of Saukville, which has an unemployment rate of 0.0%. Southeastern Wisconsin has a total unemployment rate of 5.7%.

TABLE 7: Employment Status.

	Southeastern Wisconsin		Ozaukee County		Town of Cedarburg		City-Village Average		Town Average	
	Total	% of Total	Total	% of Total	Total	% of Total	Total	% of Total	Total	% of Total
Population 16 Years and Over	1,479,309	100.0%	62,858	100.0%	4,310	100.0%	10,901	100.0%	2,669	100.0%
In Labor Force	1,009,387	68.2%	45,255	72.0%	3,152	73.1%	7,622	69.9%	2,017	75.6%
Civilian Labor Force (Employed)	954,443	64.5%	44,203	70.3%	3,126	72.5%	7,435	68.2%	1,968	73.7%
Civilian Labor Force (Unemployed)	53,951	3.6%	1,016	1.6%	26	0.6%	176	1.6%	50	1.9%
% of Civilian Labor Force (Unemployed)	-	5.7%	-	2.3%	-	0.8%	-	2.3%	-	2.1%
Armed Forces	993	0.1%	36	0.1%	0	0.0%	11	0.1%	0	0.0%
Not in Labor Force	469 922	31.8%	17 603	28.0%	1.158	26.9%	3 279	30.1%	652	24.4%

## **Occupation**

Occupational status considers individuals who are employed in the civilian labor force and are 16 or older. Of these individuals in the Town of Cedarburg, 47.0% are employed in management and professional fields (Table 8). Approximately 28.8% are employed in sales and office professions, and 9.6% work in production, transportation, and material moving occupations. This is comparable to Ozaukee County and surrounding cities and villages. When compared to the Town of Cedarburg, surrounding towns have fewer employed in management and professional fields (36.9%) and more in the production, transportation, and material moving operations (17.9%).

TABLE 8: Occupation.

	Southeastern Wisconsin		Ozaukee County		Town of Cedarburg		City-Village Average		Town Average	
	Total	% of Total	Total	% of Total	Total	% of Total	Total	% of Total	Total	% of Total
Employed Civilian Population Age 16+	954,443	100.0%	44,203	100.0%	3,126	100.0%	7,435	100.0%	1,968	100.0%
Management, Professional, & Related Occupations	322,811	33.8%	18,910	42.8%	1,470	47.0%	3,741	50.3%	726	36.9%
Service Occupations	129,294	13.6%	4,656	10.5%	275	8.8%	695	9.3%	220	11.2%
Sales and Office Occupation	257,051	26.9%	11,447	25.9%	900	28.8%	1,922	25.9%	455	23.1%
Farming, Fishing, & Forestry Occupations	2,273	0.2%	176	0.4%	12	0.4%	16	0.2%	19	1.0%
Construction, Extraction, & Maintenance Occupations	72,766	7.7%	2,783	6.3%	169	5.4%	332	4.5%	195	9.9%
Production, Transportation, & Material Moving Occupations	170,248	17.8%	6,231	14.1%	300	9.6%	728	9.8%	353	17.9%